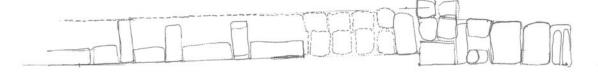
Hippos (Sussita) Excavations 2011 – 12th Season Daily Log + Drawing


Date: <u>26 July 11</u> Area: <u>NIP</u> Manager: <u>Schuler</u>	
--	--

Squares	G9	XXYY0	XXYY0
Loci	1940	1941	1941
Baskets	2459	2460	2461
Walls	1298	•	
Floors	1939		

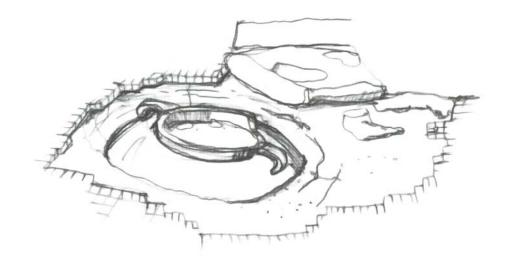
- 1) Northeast Zone
 - a) Continued work in Square XX/yy1.
 - (1) Goal = Explore east wall (W1298) of peristyle house
 - (2) Starting elevation = 132.20
 - (3) Ending elevation = 132.15
 - (4) Worked ended

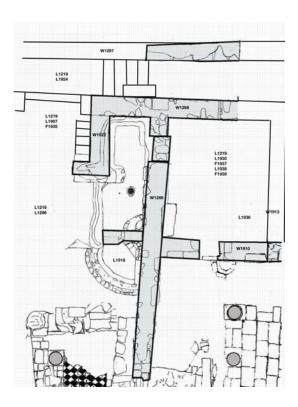






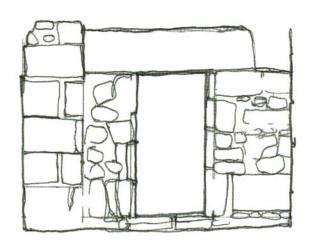
- b) Conservation of mosaic floor in XXYY0
 - (1) Basket = 2460, 2461
 - (2) Starting elevation = 130.08 (top of channels), 129.84 (mosaic)
 - (3) Ending elevation = 129.84
 - (4) Workers identified a thin line of plaster, indicating that the fixture on the north wall had a comparable feature on the south. The features are 78 cm apart offset to the north.
 - (5) In a lacuna in the mosaic (F1939), conservators identified a pot buried into the floor. Someone had cut the mosaic to insert the pot. The pot is Kfar Hananya form C.
 - (6) We covered and hid the pot for excavation tomorrow.





2) Southwest Zone

- a) Continued work in Square G9.
 - (1) Goal = Excavate NW room of alpha complex
 - (2) Basket = 2459
 - (3) Starting elevation = 128.78
 - (4) Ending elevation = 128.09
 - (5) Soil is Horizon C.
 - (6) Reached threshold and floor in eastern part of square.
 - (7) Nail fragment # 600 (Found in the west side of the square (west of W2002), Head width: 4.5 cm x 3.5 cm, Shaft width: 1 cm)



69 her face

- (8) There may be a north to south stylobate forming a corner with the one in F9
- (9) In the western part of the square, had difficulty identifying floor.

